

Pontificia Universio
Water Landscape: A proposal for the coexistence of current ancestral and thematic values in the Chile
Consu

Reincoporación de la materia orgánica al ciclo ecológico por su consumo por animales marinos atraídos por las algas y por el oxígeno liberado por estas.....

 $0^{2}$ 

Artefacto, apertura I Punto de incorporación ecológica acuícola Planta, elevación y corte Esc. 1:100

Santiago, Chile sidad Católica de Chile 2017 ilean Patagonian fjords nsuelo Roldán Diethelm





## PERFORMATIVE NATURE

**Barcelona International Landscape Architecture Biennial** 

September 2018 Barcelona SCHOOL PRIZE

## X International Landscape Architecture Biennial

Máster d'Arquitectura del Paisatge -DUOT - UPC ETSAB- Escola Tècnica Superior d'Arquitectura de Barcelona Avenida Diagonal, 649 piso 5 08028 Barcelona-Spain

## **TECHNICAL DOSSIER**

Title of the project	of the project Water Landscape: A proposal for the coexistence of current ancestral and thematic values in the Chilean Patagonian fjord		
Authors		Consuelo Roldán Diethelm	
Title of the course		Final project	
Academic year		2017	
		Alejandra Bosch Kreis	
Teaching Staff Department/Section/F	rogram of belonging	Master in Landscape Architecture	
University/School		Pontificia Universidad Católica de Chile	

## Written statement, short description of the project in English, no more than 250 words

"A cultural landscape is the mark of man's work on the territory," says Joaquín Sabaté. However, there are cultures that have disappeared without leaving visible traces, will their landscapes have disappeared with them?

In the Chilean Patagonia, in the middle of the tangled labyrinth of fjords and channels, the Chonos inhabited 6,000 years ago, a town that almost did not live in the land, and that built in the water the first architectural topography that allowed to inhabit this hostile environment: dalca, which was later used by European explorers who conquered these southern lands. According to the historian Matthew Martinic, "... This contribution of the chonos contributed to the development of a strongly rooted culture in maritime traditions and that extends to the present ... "1

Six millennia of history passed leaving immaterial traces in the culture, evideble by means of maps, because these allow "that new worlds, eidetic and physical,

emerge, allowing even to update their potential" .2

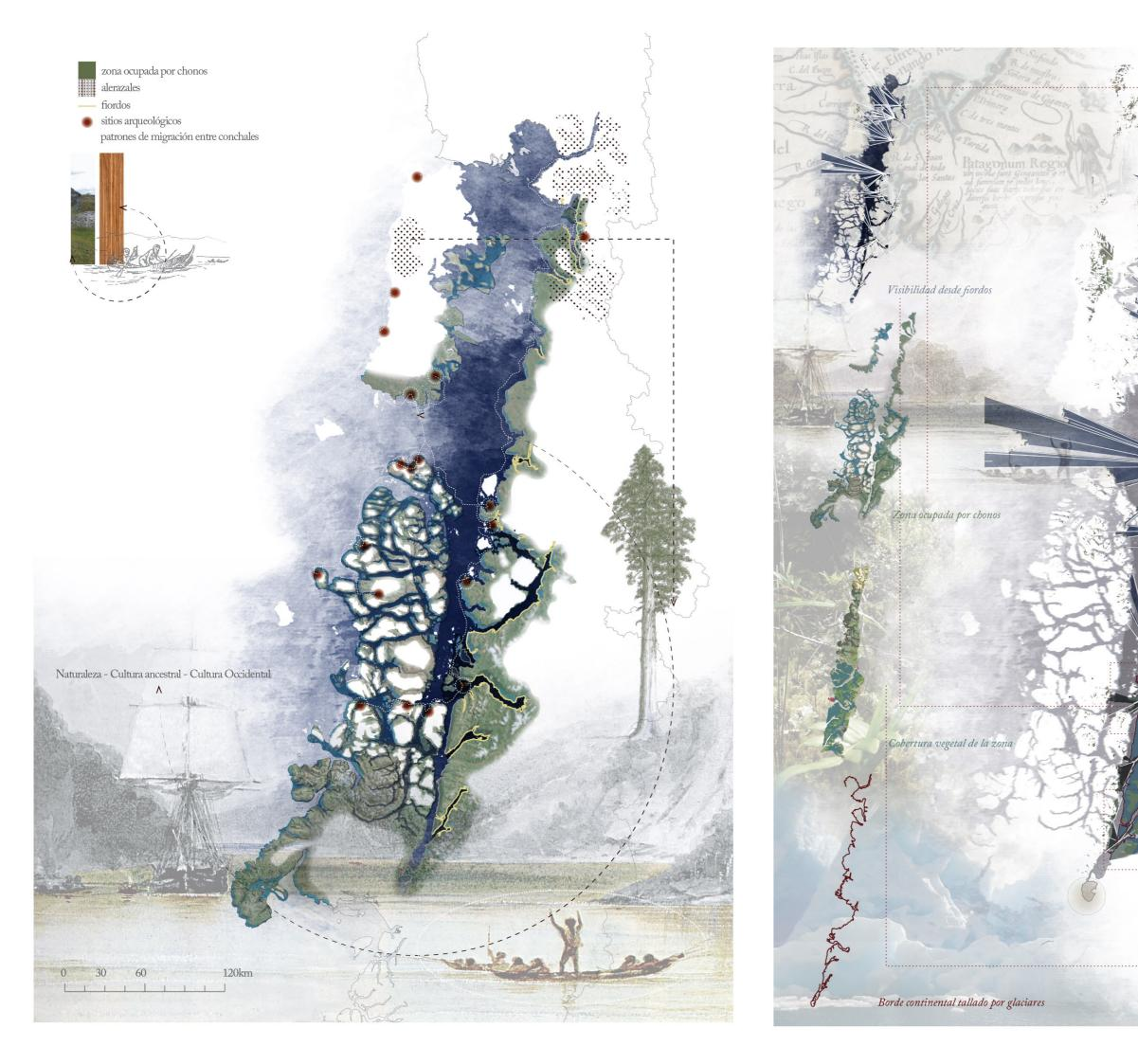
The maps will lead to elucidate the location of the geographical piece that contains the so-called "Landscape of Water", which is currently occupied by

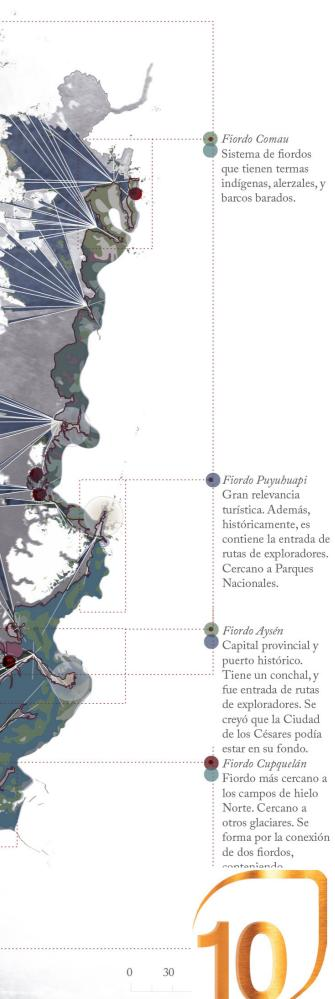
aquaculture, which is the second national productive activity. So in what way can we use the tools of Landscape Architecture to coexist the past and the present? That is, the ancestral landscape with the productive landscape of the austral fjords?

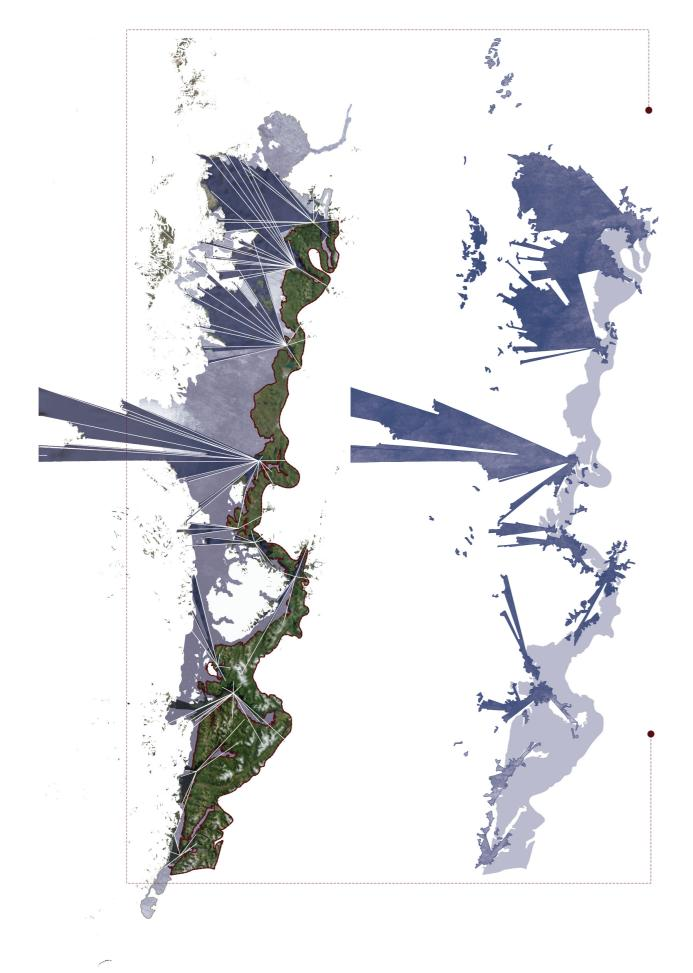
1 Martinic, M. (2005) De la Trapananda al Áysen. Santiago: Pehuén. Pág. 35. 2 Corner, J. (2014). The Agency of Mapping: Speculation, Critique and Invention. New York: Princeton Architectural Press. Pag. 198.

For further information Máster d'Arquitectura del Paisatge -DUOT - UPC

T: + 34 93 401 64 11 / +34 93 552 0842 Contact via email at: biennal.paisatge@upc.edu Consult the web page http://landscape.coac.net/







0 30 60 120km



