

Unive
Bet
Francisca

Santiago, Chile. iversidad Diego Portales 2017 detween Urban and Rural ca Isabel Vergara Cabello





PERFORMATIVE NATURE

Barcelona International Landscape Architecture Biennial

September 2018 Barcelona SCHOOL PRIZE

X International Landscape Architecture Biennial

Máster d'Arquitectura del Paisatge -DUOT - UPC ETSAB- Escola Tècnica Superior d'Arquitectura de Barcelona Avenida Diagonal, 649 piso 5 08028 Barcelona-Spain

TECHNICAL DOSSIER

Title of the project	Between Urban and Rural	
Authors	Francisca Isabel Vergara Cabello	
Title of the course	Landscape workshop	
Academic year	2017	
Teaching Staff	Francisca Saelzer, Pedro Pedraza, Andrés San Martin	
Department/Section/Program of belonging		
University/School	Universidad Diego Portales	

Written statement, short description of the project in English, no more than 250 words

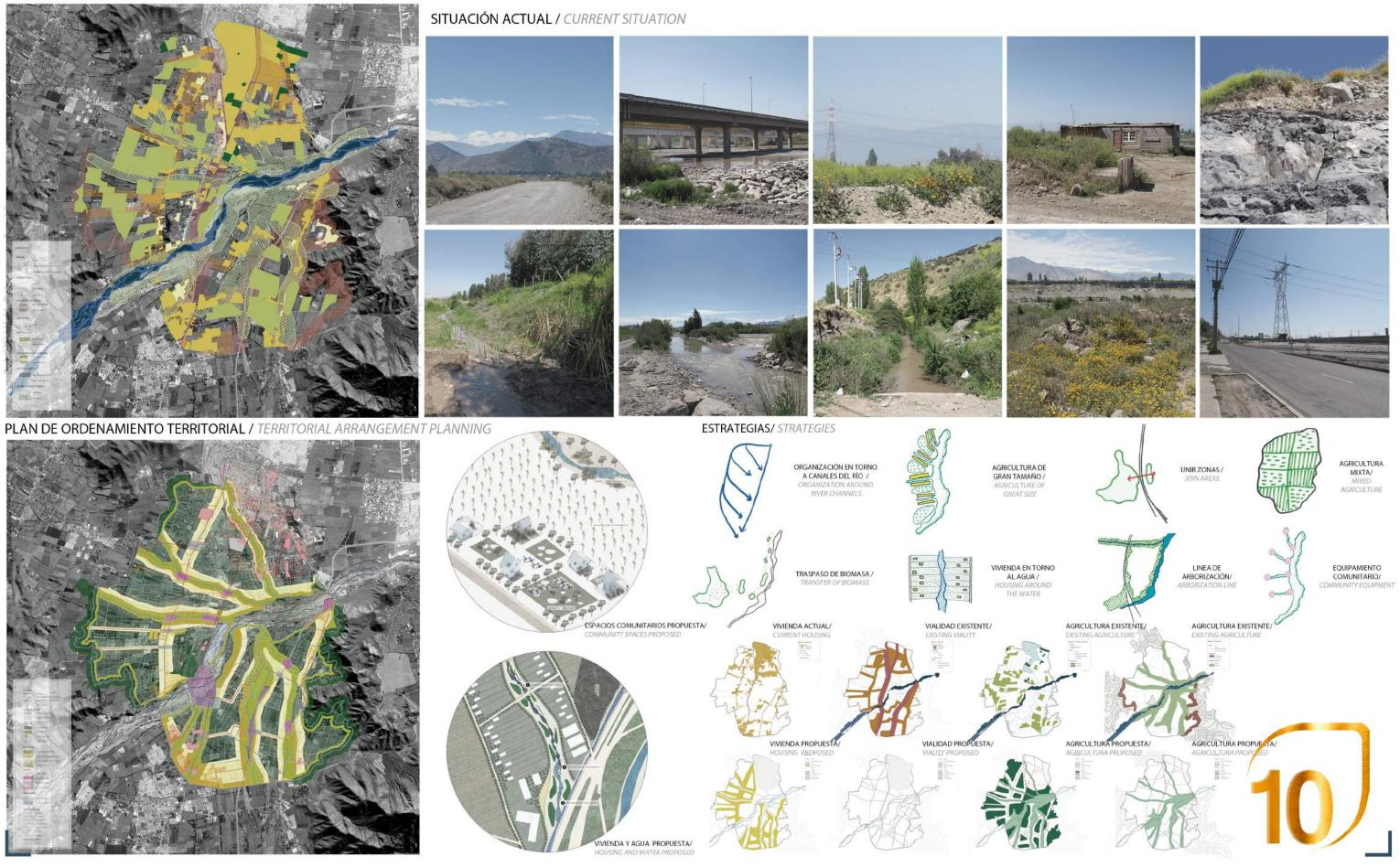
This proyect develops in a workshop named "Landscape as Urbanism: New ways of urban livings for the outside metropolitan areas". The main objective of the proyect is to establish the landscape as the element which structures design at an urban and territorial scale, reorganizing and conducting energy and matter flows and creating new territorial combinations and potencialities. The case consists on the south peripheral expansion of Santiago, which under the actual suburban expansive models of its edges, consume agricultural lands and affects the eco-sistemic services given by the river and surrounding hills. Based on a territorial and landscaping proposal, the proyect looks forward to explore other ways of urban development, different from the city-countryside binomial, attaining a third model called the "rur-urban". This model establishes from a "Territorial Ordening Plan" (TOP) developed in landscape units and potential real estates, making a contribution to the integration and protection of Maipo River, its channels, riveras and the pre-existant natural elements like hills and agricultural plantations, considering it as a main active in the conformation of associated economies, feeding security themes and for its cultural and lanscaping value. In its neighborhood approach, the proyect proposes a fluvial park of river edge that cleans and uses the water of the river generating recreational areas for the community and providing new rur-urban areas with mixed neighborhoods that set up starting from the natural and artificial river channels. The proyect looks forward to reconnect both edges of the freeway through a green infrastructure proyect.

For further information Máster d'Arquitectura del Paisatge -DUOT - UPC

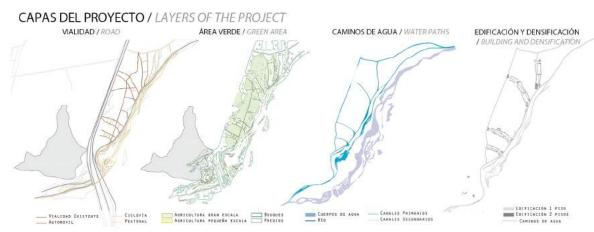
T: + 34 93 401 64 11 / +34 93 552 0842 Contact via email at: biennal.paisatge@upc.edu Consult the web page http://landscape.coac.net/

RÍO MAIPO | LO RURURBANO: INTEGRACIÓN ENTRE URBANO Y RURAL / BETWEEN URBAN AND RURAL

ANÁLISIS TERRITORIAL / TERRITORIAL ANALYSIS



RÍO MAIPO | LO RURURBANO: INTEGRACIÓN ENTRE URBANO Y RURAL / BETWEEN URBAN AND RURAL



FITODEPURACIÓN DE LAS AGUAS GRISES /

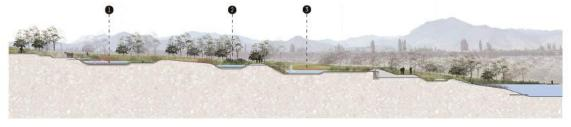
FITODEPURATION OF THE GRAY WATERS

- PRETRATAMIENTO: FILTROS CON GRAVILLA PARA LOS RESIDIOS MAYORES (CRIBADO, DESARENADO)
- 1 TRATAMIENTO PRIMARIO: RETIENE LAS MOLÉCULAS QUE ESTÁN EN SUSPENCIÓN EN EL AGUA. (FILTROS VEGE-TALES DE CARRIZOS: 4 ESTANQUES)
- TRATAMIENTO TERCIARIO: ACTIDIDAD ANTIBACTERIA-NA Y CAPACIDAD DE DESTRUCCIÓN DE COMPUESTOS SINTÉTICOS (3 ESTANQUES EN SERIE, FILTROS VE-GETALES DE JUNCOS Y DE IRIS EN EL ÚLTIMO ESTANQUE)
- TRATAMIENTO SECUNDARIO: ELIMINA LAS MATERIAS ORGÁNICAS (INFILTRACIÓN EN ARENA: 2 ESTANQUES)



FUENTE: WATERSCAPES. EL THATAMIENTO DE AUUAS RESIDU MEDIANTE SISTEMAS VEGETALES.

CORTE 1 PARQUE FLUVIAL Y FITODEPURACIÓN / SECTION 1 FLUVIAL - FITODEPURATION



ESTANQUES DE FITODEPURACIÓN

CORTE 2 VIVIENDA Y AGRICULTURA / SECTION 2 HOUSING AND AGRICULTURE



CORTE 3 BIO PASARELA / SECTION 3 ECO BRIDGE



PLAN MAESTRO RÍO MAIPO / RÍO MAIPO MASTER PLAN



RÍO MAIPO | LO RURURBANO: INTEGRACIÓN ENTRE URBANO Y RURAL / BETWEEN URBAN AND RURAL

SITUACIÓN PROPUESTA / PROPOSED SITUATION

