

## **TECHNICAL DOSSIER**

Title of the project	Mud Gallery "Association Loceras de Pilén"
Authors	Javiera Caro Soto
Title of the course	Final Degree Project
Academic year	2019
Teaching Staff	Germán Valenzuela
Department/Section/Program of belonging	Architecture
University/School	School of Architecture of University of Talca

Written statement, short description of the project in English, no more than 250 words

At the arrival of the conquerors who were seeking fortune, the now called Central Valley of Chile posed great risks of ambushes and the powerful rivers that from time to time cut the road and posed a sometimes impossible difficulty. Thus, the preferred route for those first foreign hosts were the ancient indigenous roads that crossed the mountain range of the thing, founding the oldest towns in the Nation and merging local cultures.

Four hundred years later some of those practices are still maintained as a result of the hybridization of two cultures. Pottery is one of them. A group of women in the town of Pilen are one of their strongholds, a human heritage that despite virtual abandonment, have managed to put their craft under cover by teaching, manufacturing, and selling their handicrafts.

The work, built in an experimental technique of steel mesh armed quincha, supposes the possibility of keeping this practice alive: it is a classroom for the days when the cold weather does not allow to be outdoors, it is an exhibition hall and also the place where to treasure your best pieces while meeting atrium with outsiders interested in their stories.

For further information Máster d'Arquitectura dePaisatge -DUOT - UPC

T: + 34 93 401 64 11 / +34 93 552 0842 Contact via email at: biennal.paisatge@upc.edu Máster d'Arquitectura dePaisatge -DUOT - UPC ETS AB - Escola Tècnica Superior d'Arquitectura de Barcelona Avenida Diagonal, 649 piso 5 08028 Barcelona-Spain

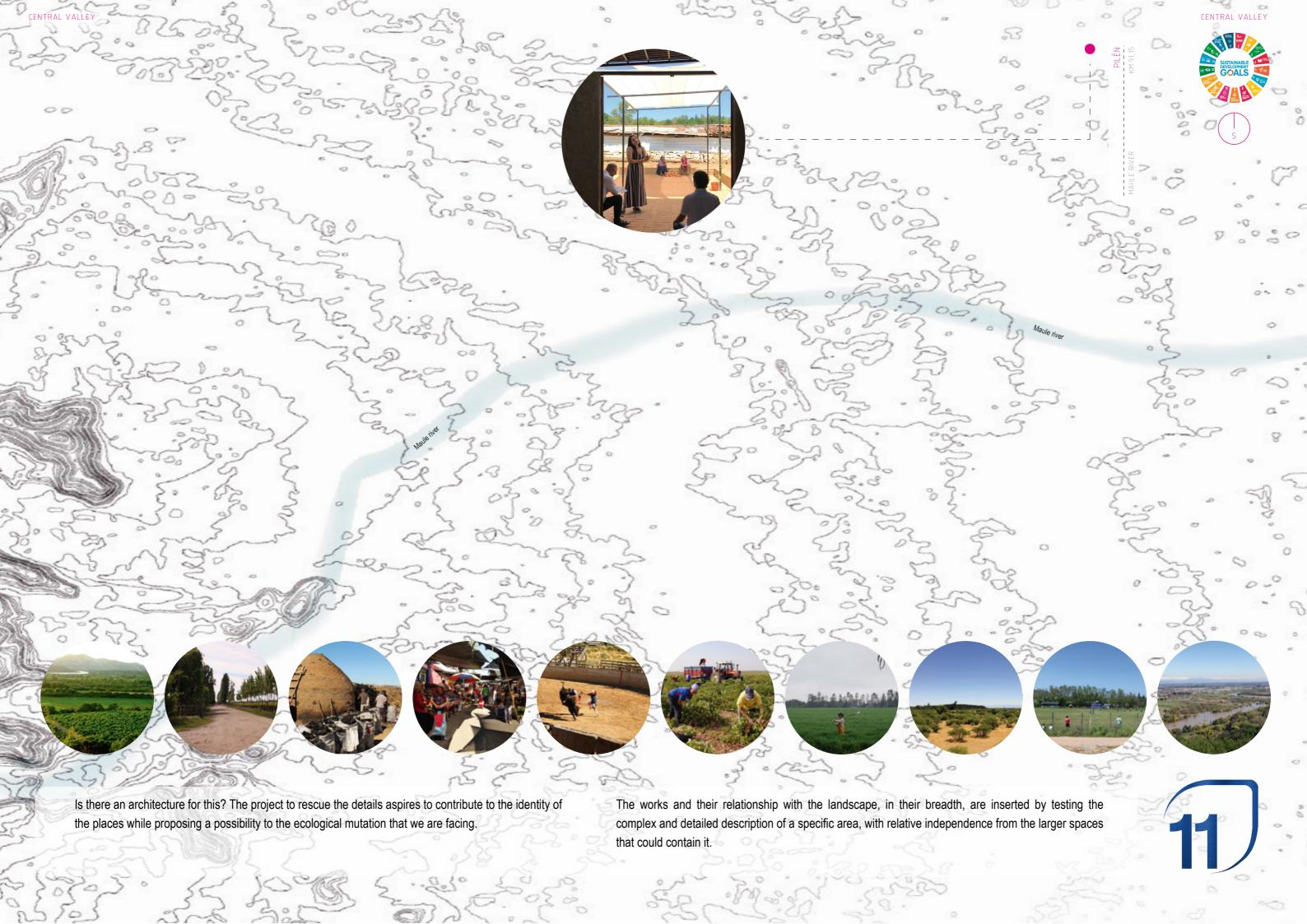


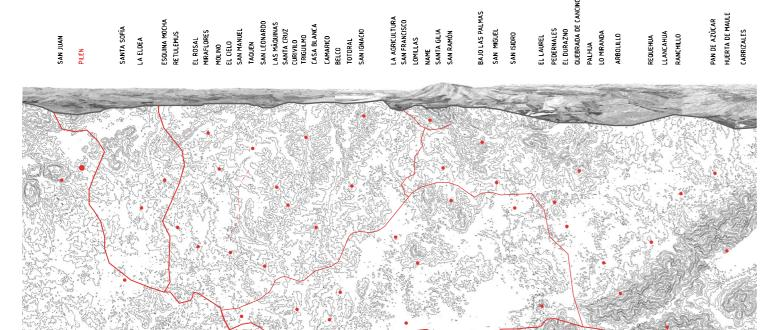


## **CLIMATE CHANGE AGAIN**

11th International Biennial Landscape Barcelona

Barcelona September 2020 SCHOOL PRIZE

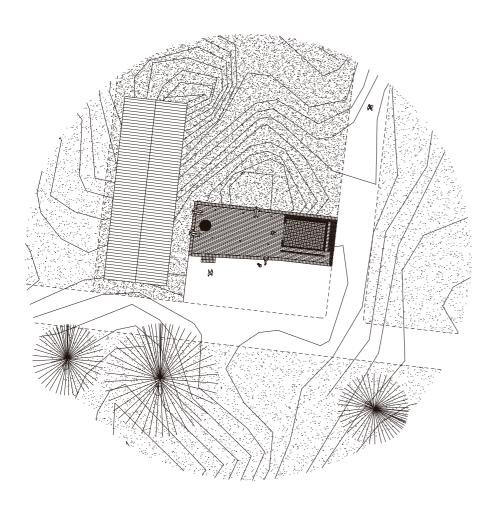


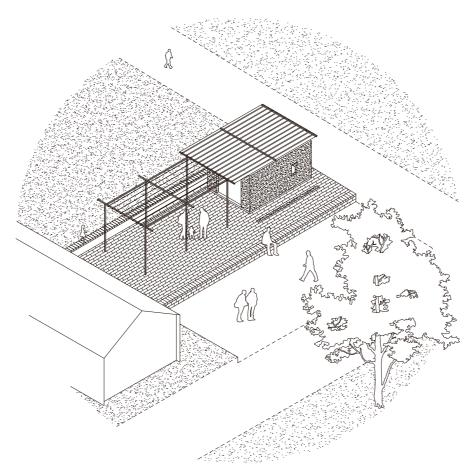


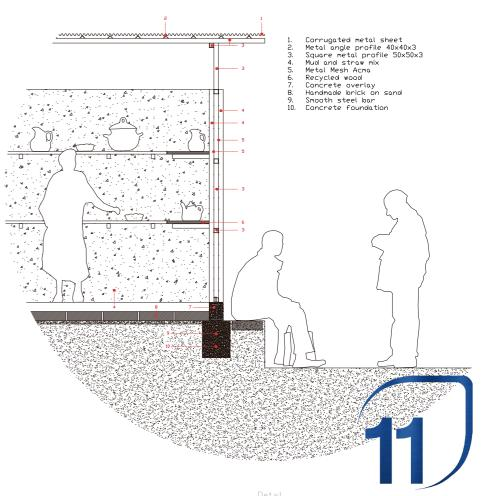
Towns cartography

5 KM

Trades cartography 2,5 KM







Isometric view







